
HAGSTROM'S STREET, ROAD

PROPERTY OWNERSHIP MAP

NASSAU COUNTY

LONG ISLAND NEW YORK

DOLPH & STEWART
Sales Agents
152 W. 42nd ST. NEW YORK

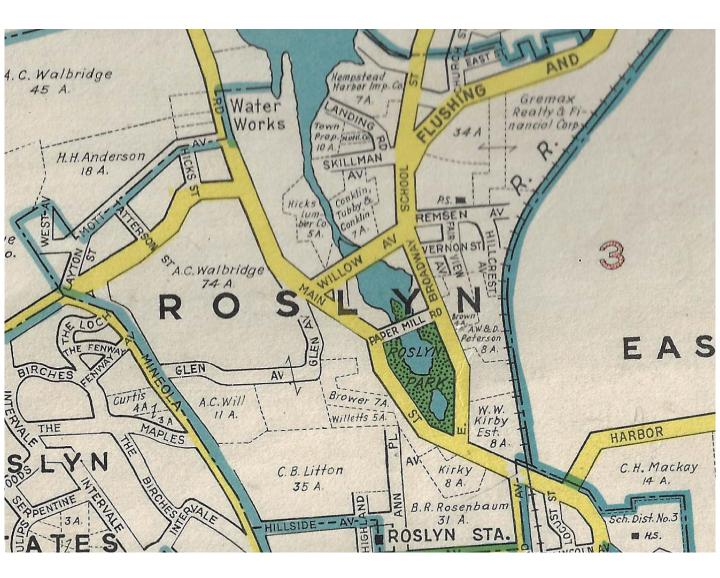


This is a copyrighted map and can not be copied in whole or in part without written permission

Copyright by HAGSTROM COMPANY, INC., N.Y.C.

Map Makers — Map Publishers

1932 Edition

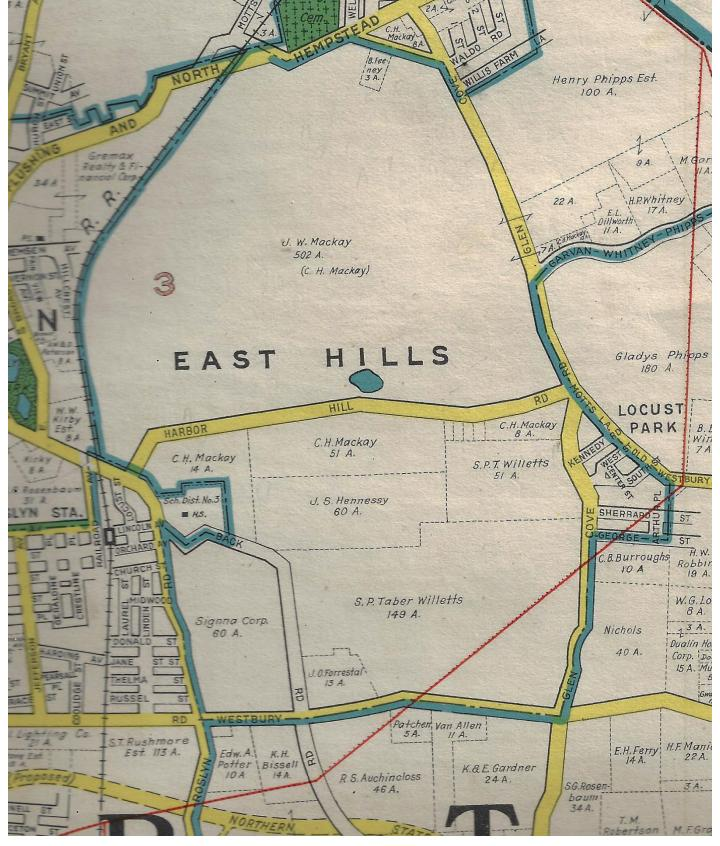


Roslyn

Note: Prior to the construction of the Roslyn Viaduct in 1949, the connecting roads of North Hempstead Turnpike through the village were School Street and Willow Avenue. These streets are now all part of Old Northern Boulevard.

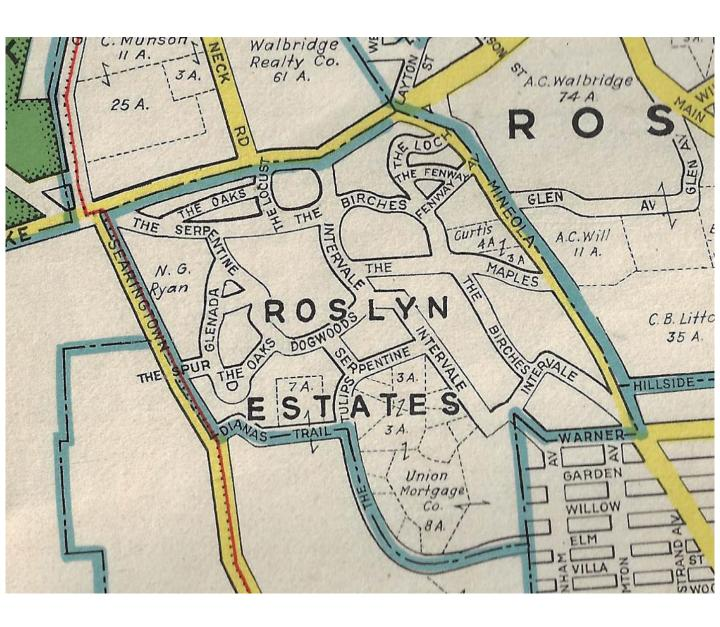


Roslyn Harbor, Glenwood Landing and Greenvale

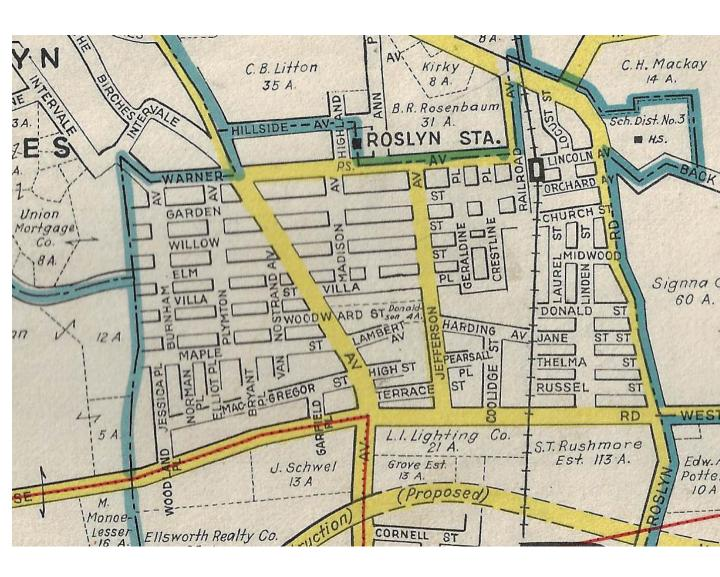


East Hills

Almost half of East Hills in 1932 consisted of Clarence Mackay's Harbor Hill Estate.



Roslyn Estates



Roslyn Heights

